

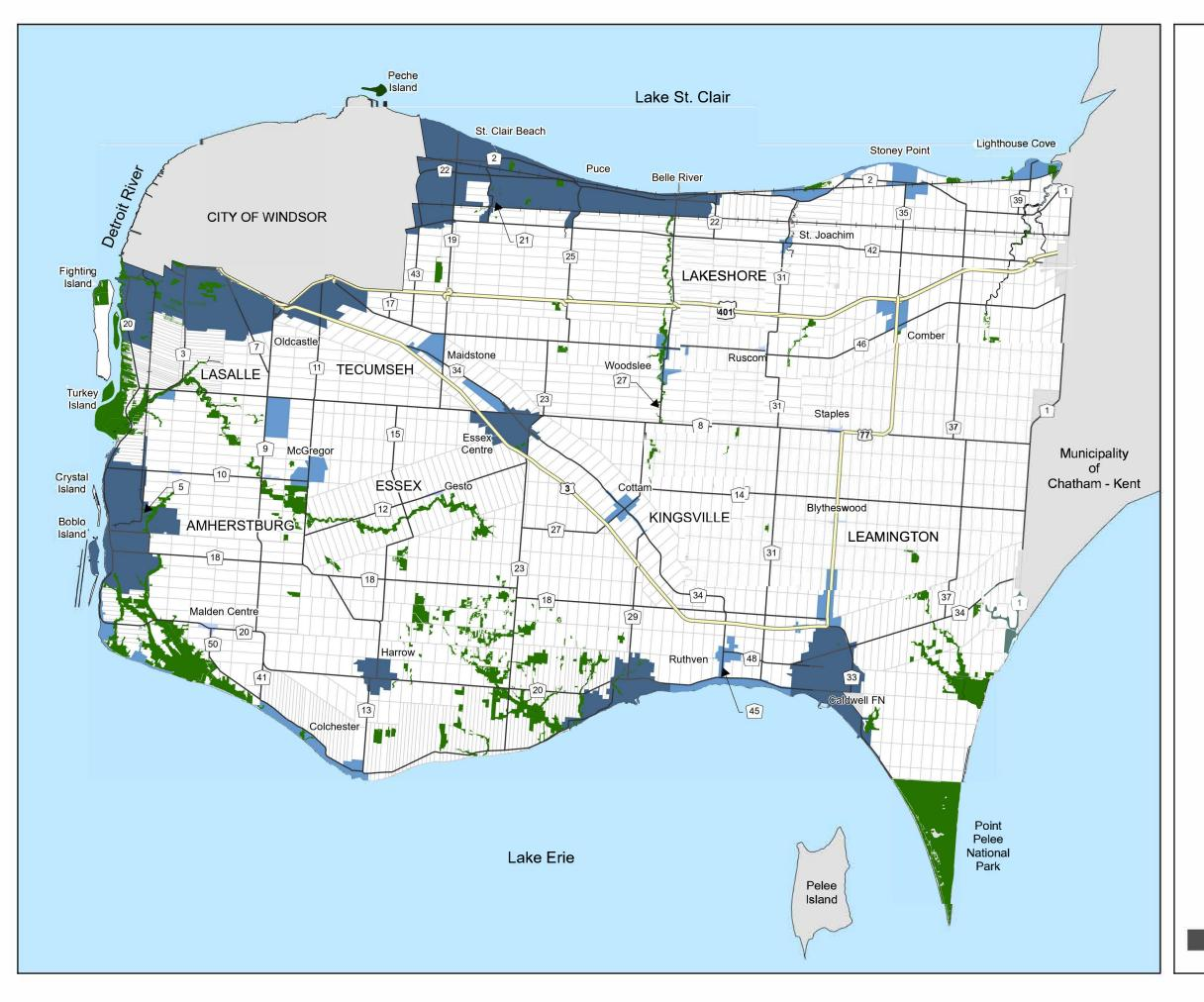


Schedule A1 Land Use Plan



Created: April 2024 Last Revised: October 2024



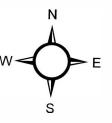




Schedule A2 Settlement Structure Plan



Created: April 2024 Last Revised: October 2024







Schedule A3

Existing or Approved Non-Agricultural Uses

(Outside Settlement Areas)

— Railway

— County Roads

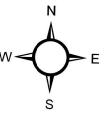
Provincial Highway

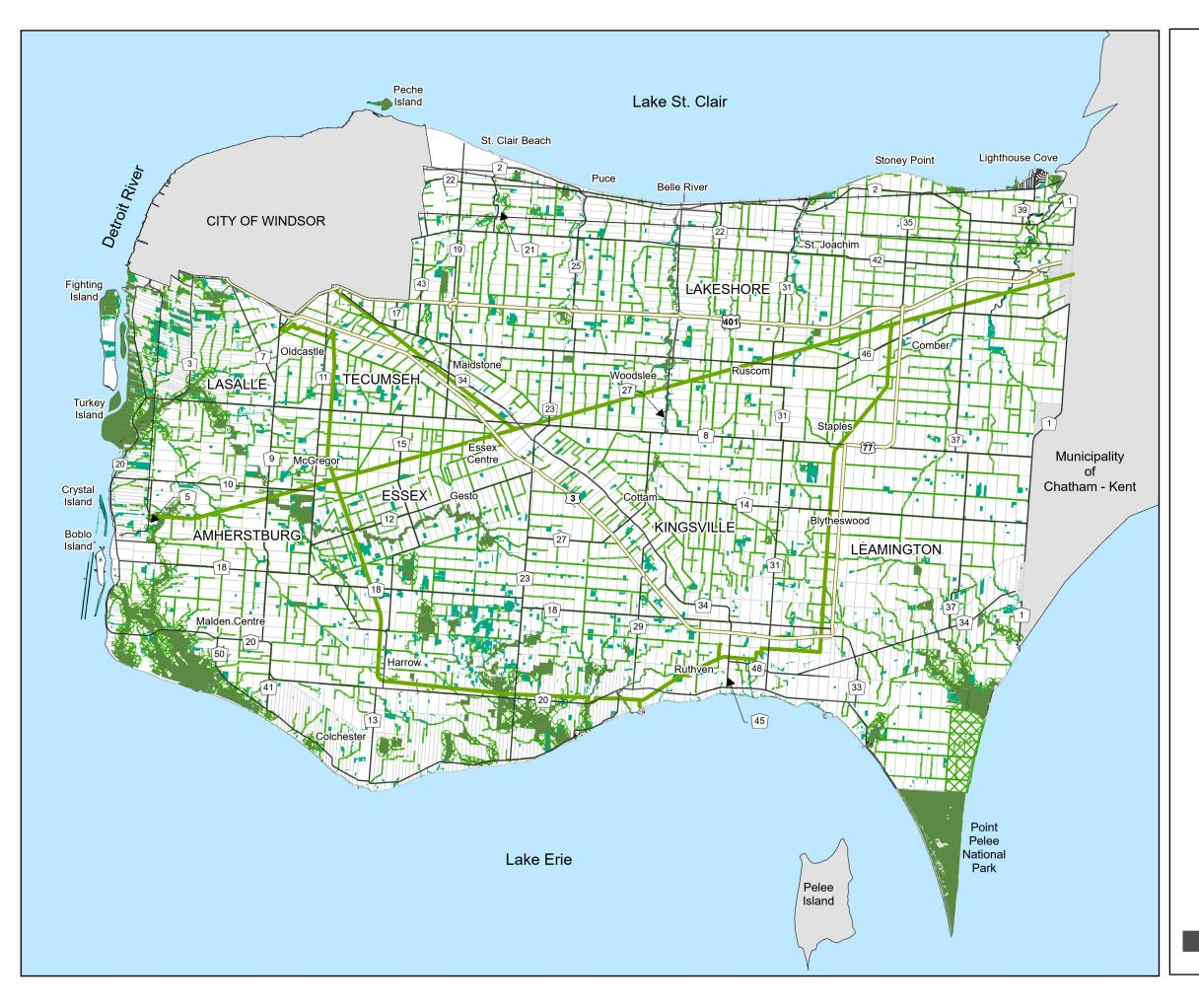
Lot Fabric

Sites with Existing or Approved Non-Agricultural Uses

Created: April 2024

Last Revised: October 2024





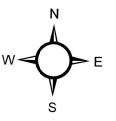


Schedule BNatural Heritage System



Created: April 2024

Last Revised: September 2024







Schedule C1

Areas Susceptible to Flooding

--- Railway

County Roads

Provincial Highway

Lot Fabric

Inland Flood Prone Areas

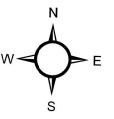
Lake St Clair, Detroit River, Lake Erie Flood Prone Area

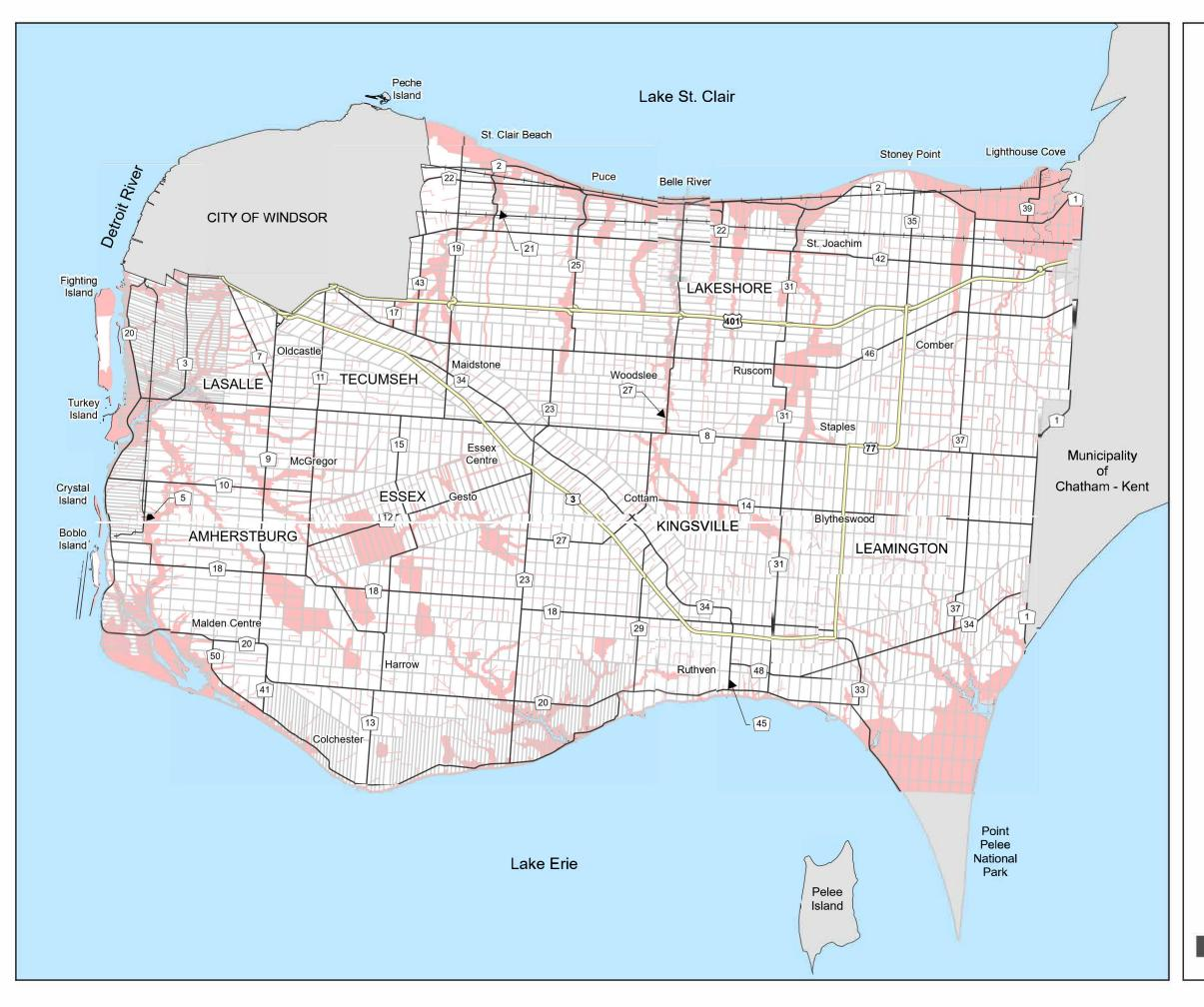
Southeast Leamington Floodprone Area

Max Flood (Exceeded the 100 yr Floodline)

Created: April 2024

Last Revised: September 2024





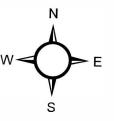


Schedule C2Regulated Areas

RailwayCounty RoadsProvincial HighwayLot Fabric

Regulated Areas Under The Conservation Authorities Act


Created: February 2024 Last Revised: September 2024



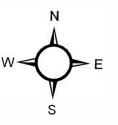




Schedule C3 Intake Protection Zones



Created: April 2024 Last Revised August 2024



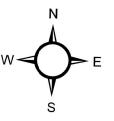


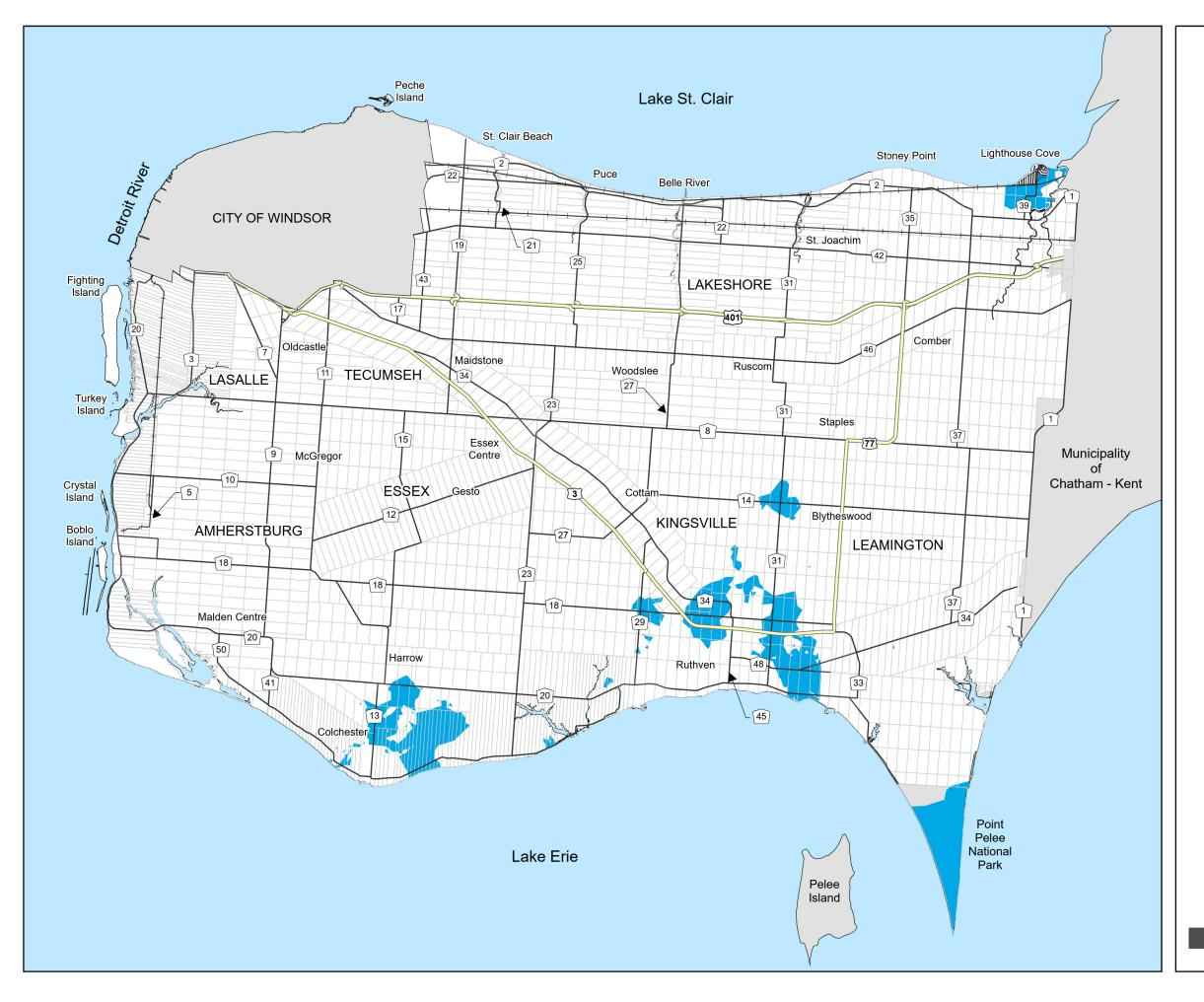


Schedule C4 Event-Based Areas

Railway
County Roads
Provincial Highway
Lot Fabric
Events-Based Areas Under Clean Water Act

Created: April 2024 Last Revised: May 2024



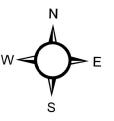


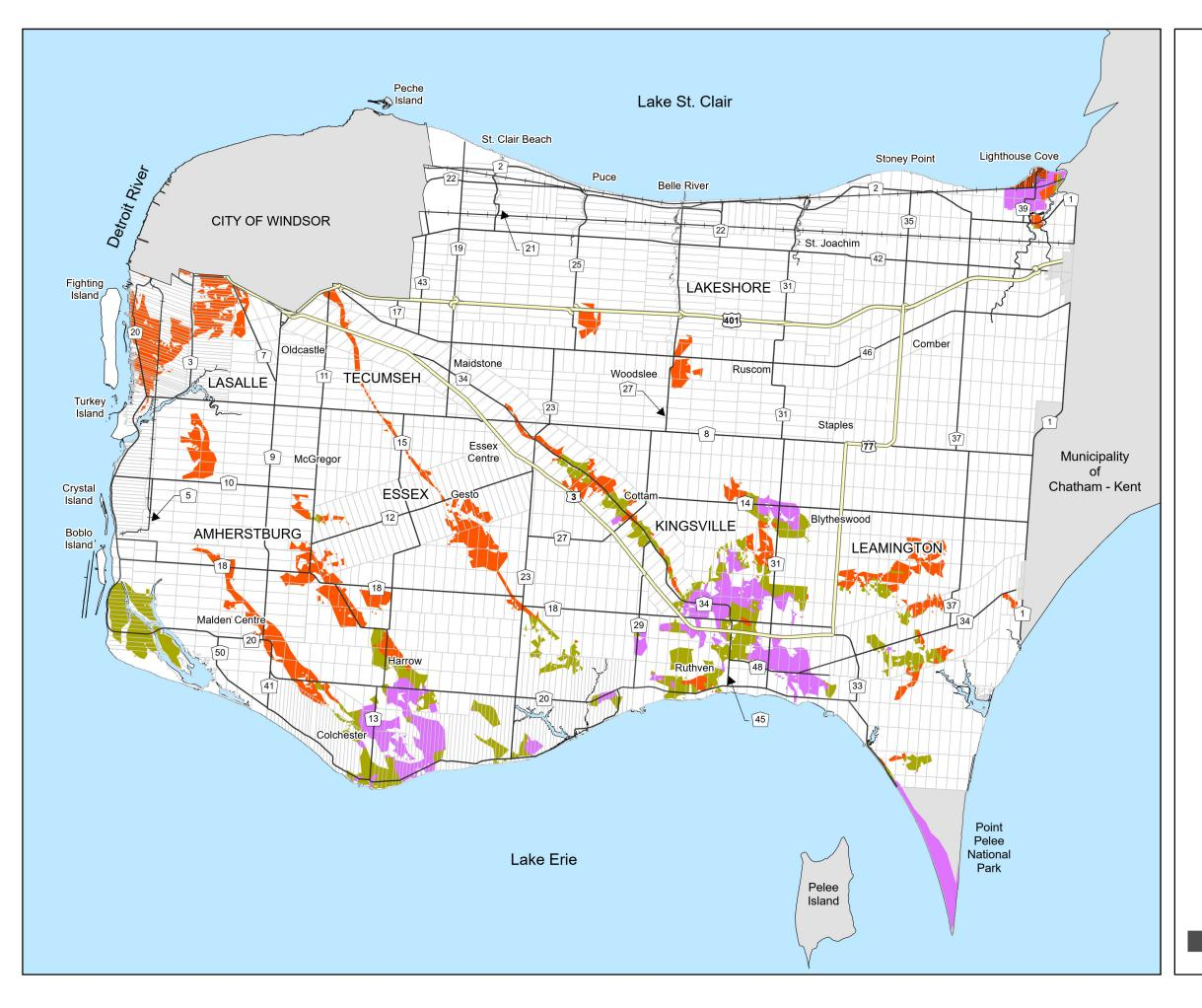


Schedule C5 Highly Vulnerable Aquifers



Created: February 2024 Last Revised: May 2024

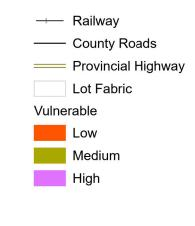




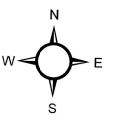


Schedule C6

Significant Groundwater Recharge Areas



Created: February 2024 Last Revised:








Schedule D1 Road System

Railway
Local Roads
County Roads
Provincial Highway
Lot Fabric

Created: April 2024 Last Revised:





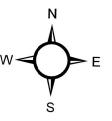


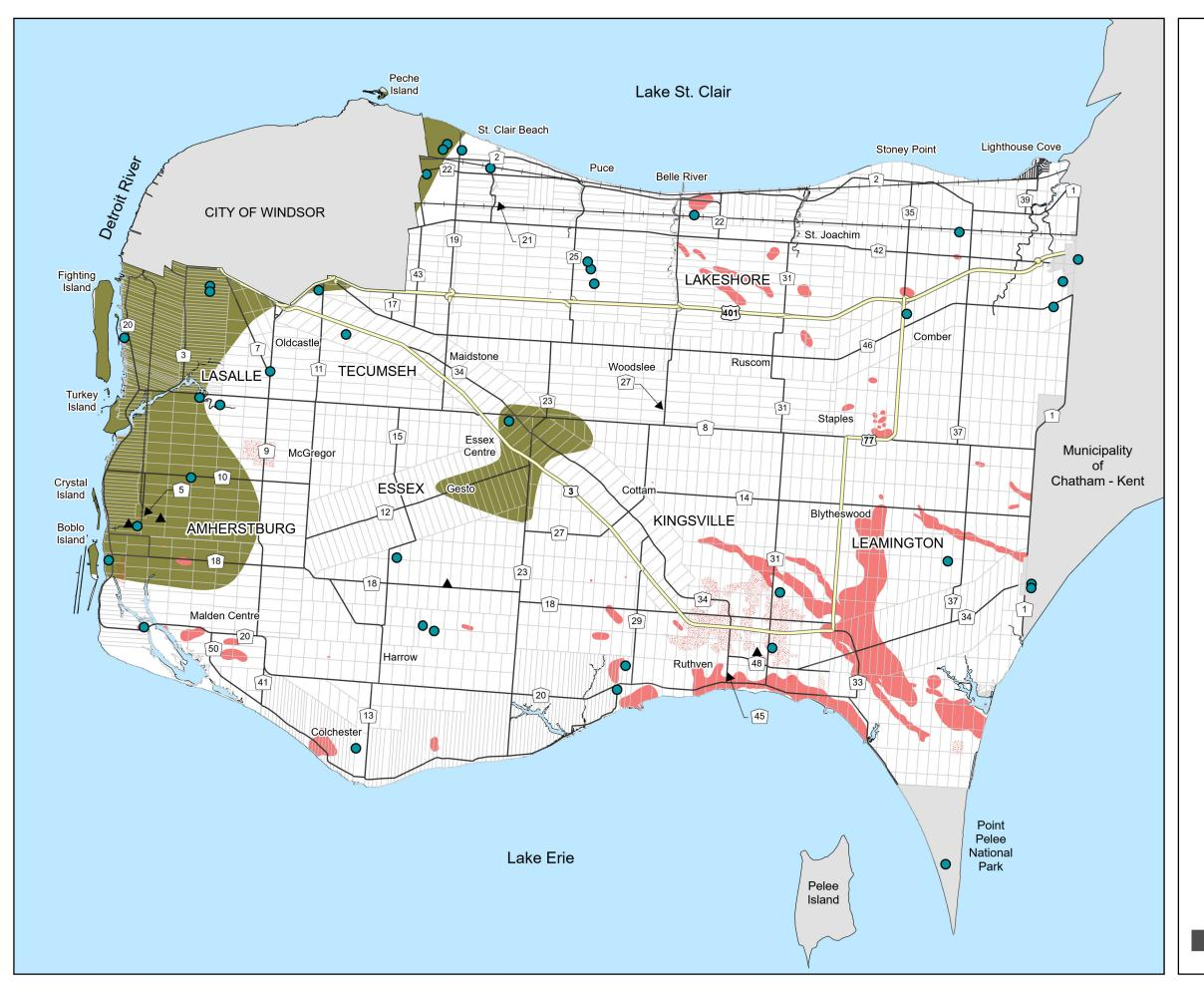
Schedule D2

Active Transportation System



Created: April 2024 Last Revised:







Schedule E1 Resources

— Railway

— County Roads

Provincial Highway

Lot Fabric

▲ Open Waste Disposal Site

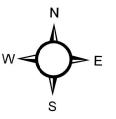
Closed/Historic Waste Disposal
 Site

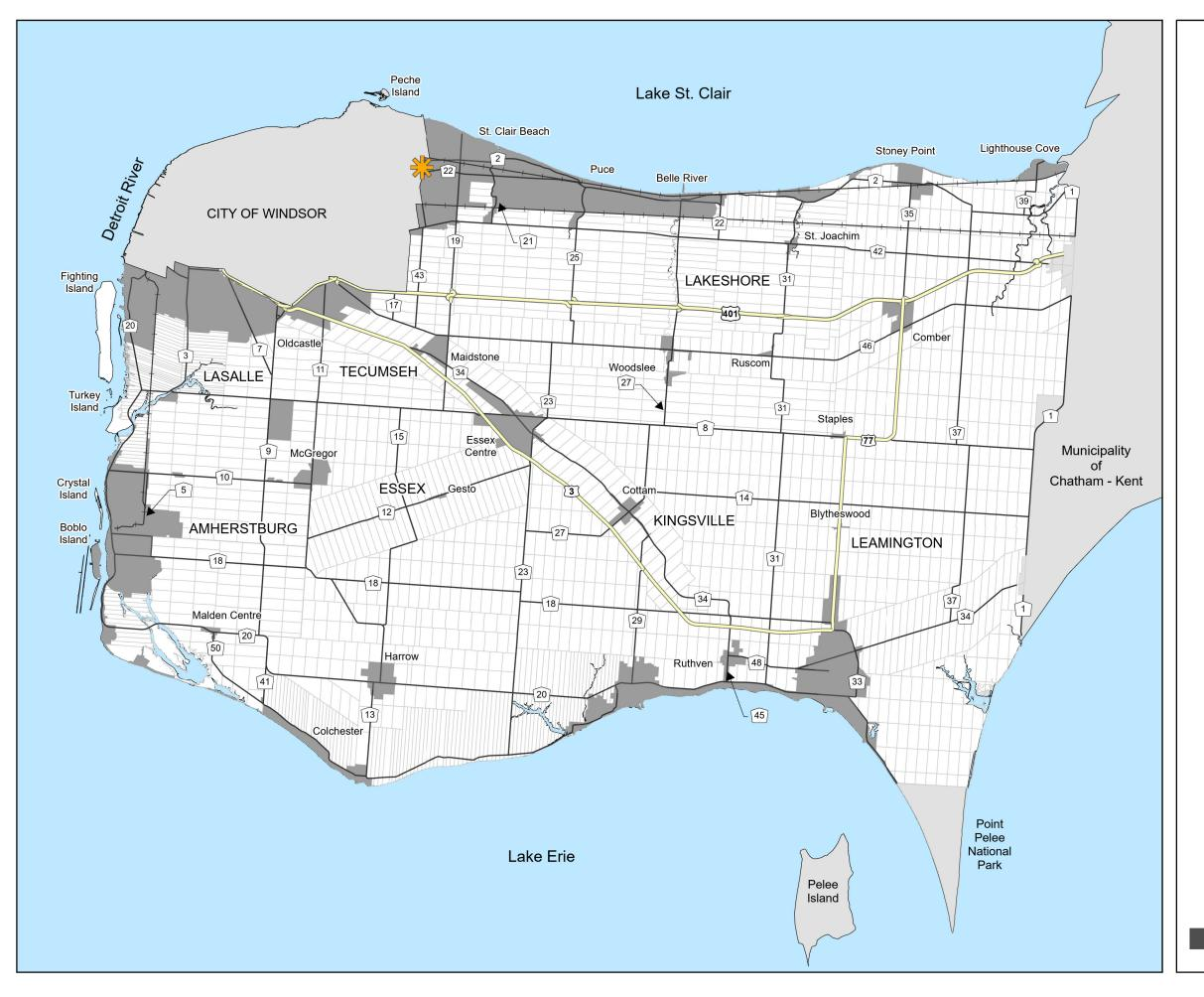
Mineral Aggregate

Petroleum

Salt Deposits

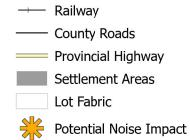
Created: April 2024 Last Revised:







Schedule F1 Windsor Airport



Created: February 2024 Last Revised:

